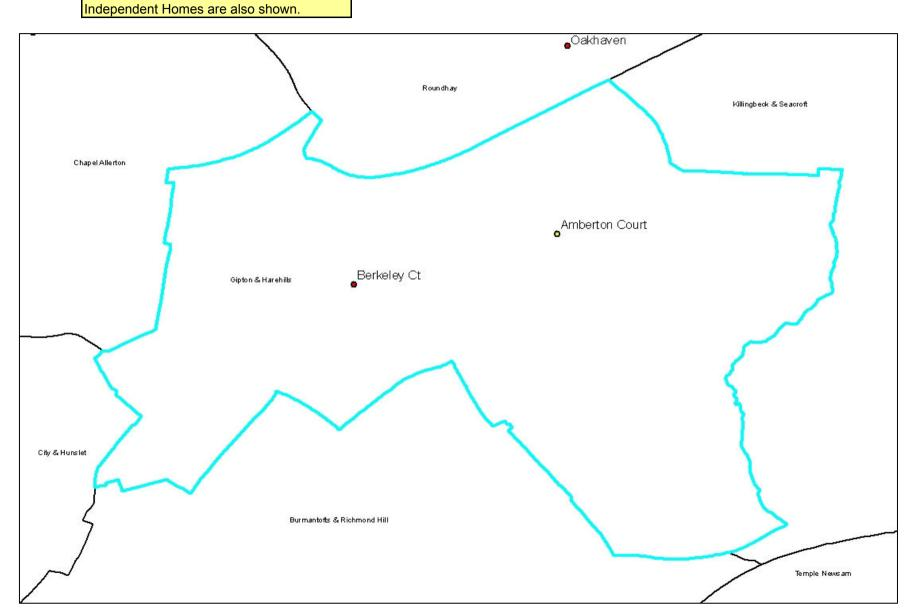
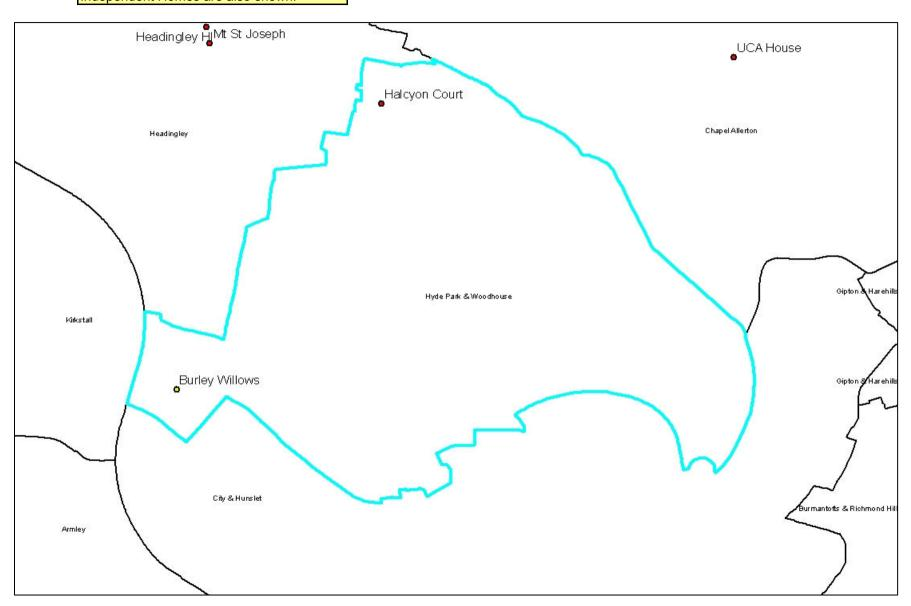
This map shows Amberton Court within the Gipton & Harehills ward boundary.

Key	•	LA Home for Older People
	•	Independent Residential



This map shows Burley Willows within the Hyde Park & Woodhouse ward boundary.
Independent Homes are also shown.

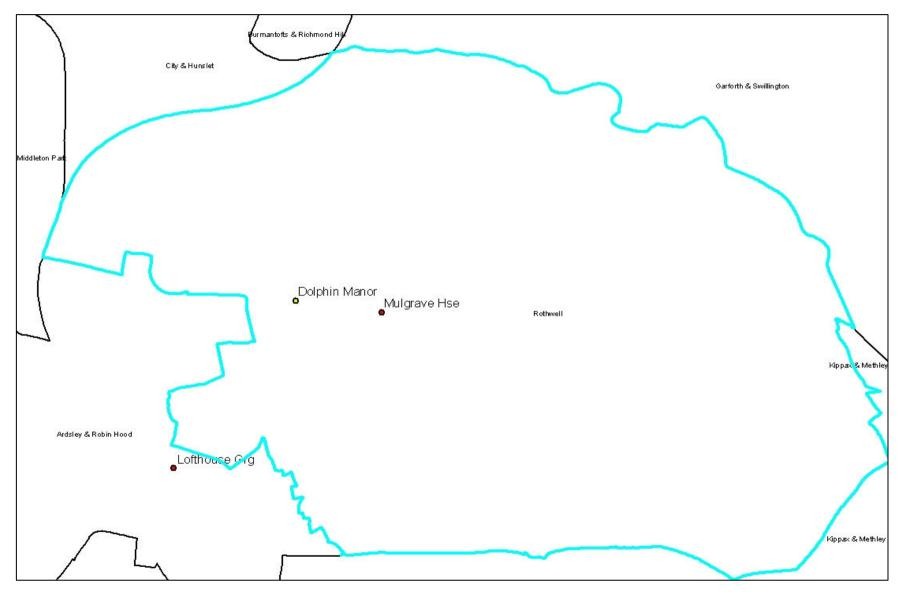
Key	•	LA Home for Older People
	•	Independent Residential



This map shows Dolphin Manor within the Rothwell ward boundary. Independent Homes are also shown.

Key

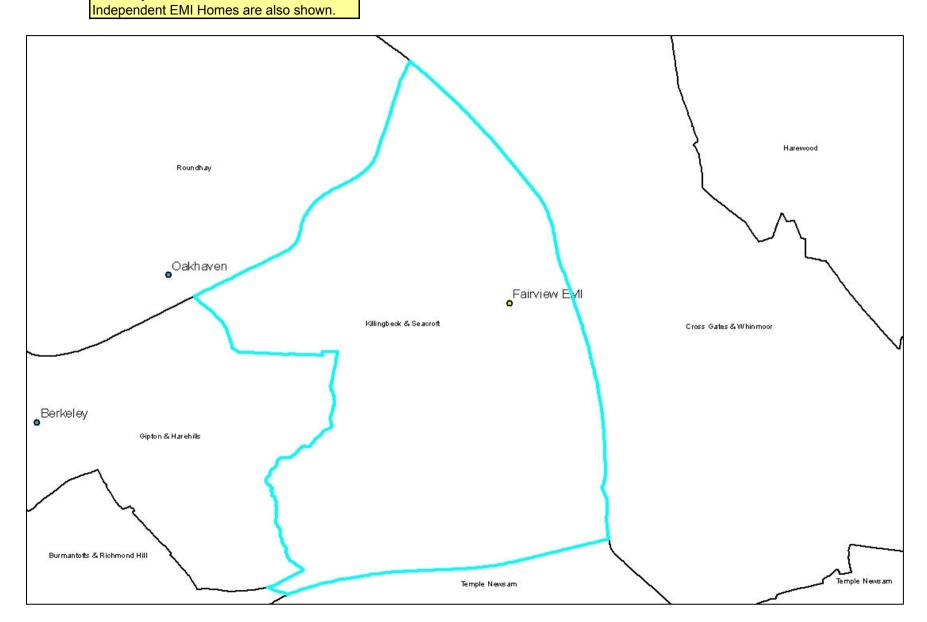
<u> </u>	LA Home for Older People
•	Independent Residential



Note: Mulgrave House and Lofthouse Grange (Lodge) have provided respite more than once in 12 months to June 2010

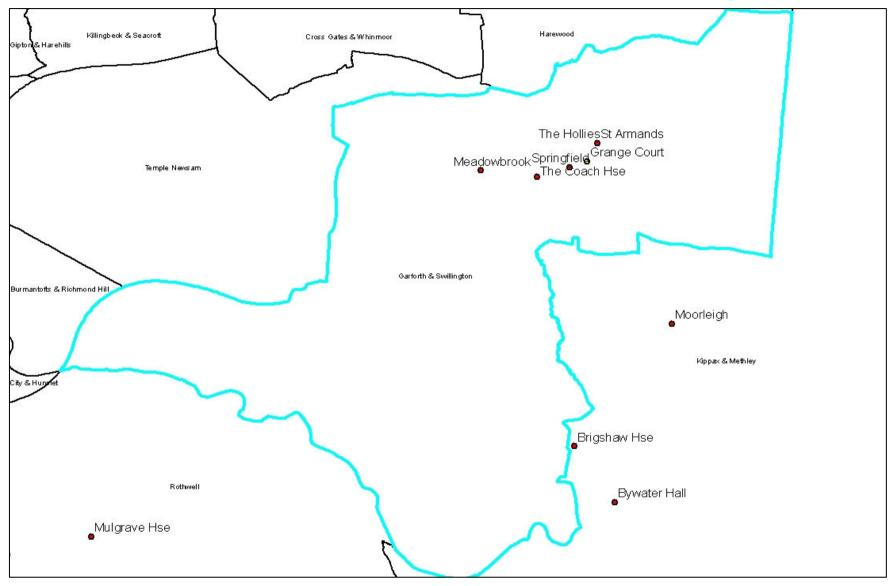
This map shows Fairview EMI Home within the Killingbeck & Seacroft ward boundary.

Key	•	LA Home for Older People
		Independent Residential EMI



This map shows Grange Court within the Garforth & Swillington ward boundary.
Independent Homes are also shown.

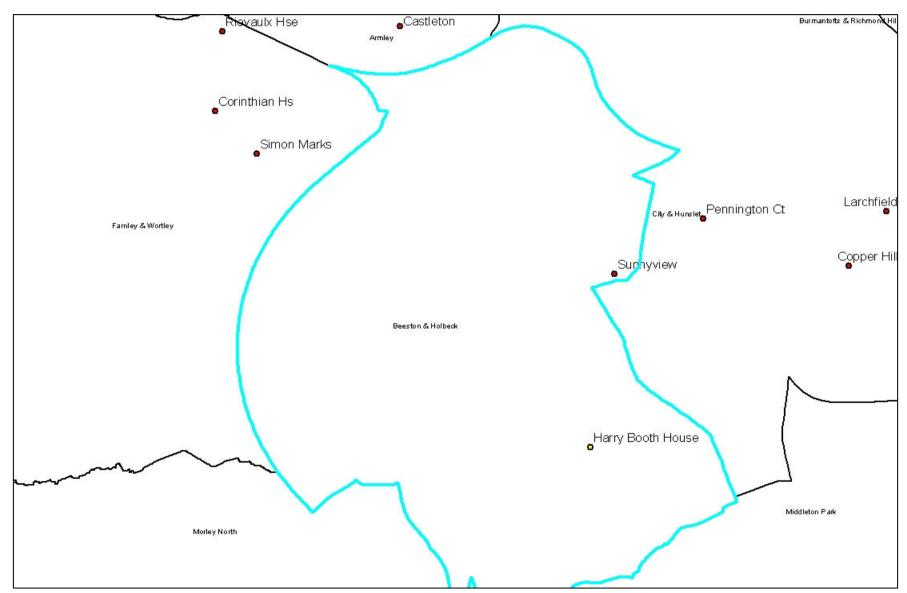
Key	•	LA Home for Older People
	•	Independent Residential



Note: Mulgrave House has provided respite more than once in 12 months to June 2010

This map shows Harry Booth House within the Beeston & Holbeck ward boundary.
Independent Homes are also shown.

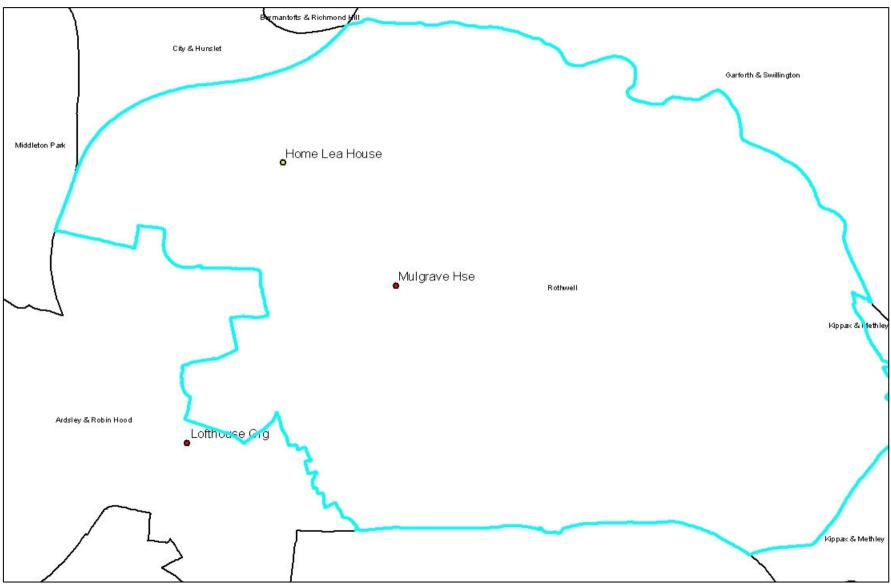
Key	•	LA Home for Older People
	•	Independent Residential



Note: Mulgrave House has provided respite more than once in 12 months to June 2010

This map shows Home Lea House within the Rothwell ward boundary. Independent Homes are also shown.

Key	•	LA Home for Older People
	•	Independent Residential

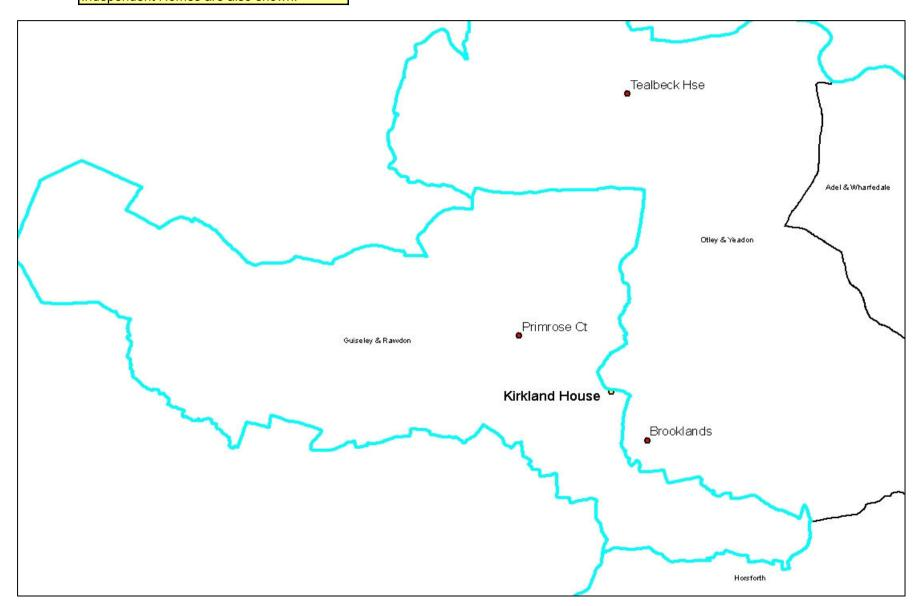


Note: Mulgrave House and Lofthouse Grange (Lodge) have provided respite more than once in 12 months to June 2010

This map shows Kirkland House within the Guiseley & Rawdon ward boundary.
Independent Homes are also shown.

Key

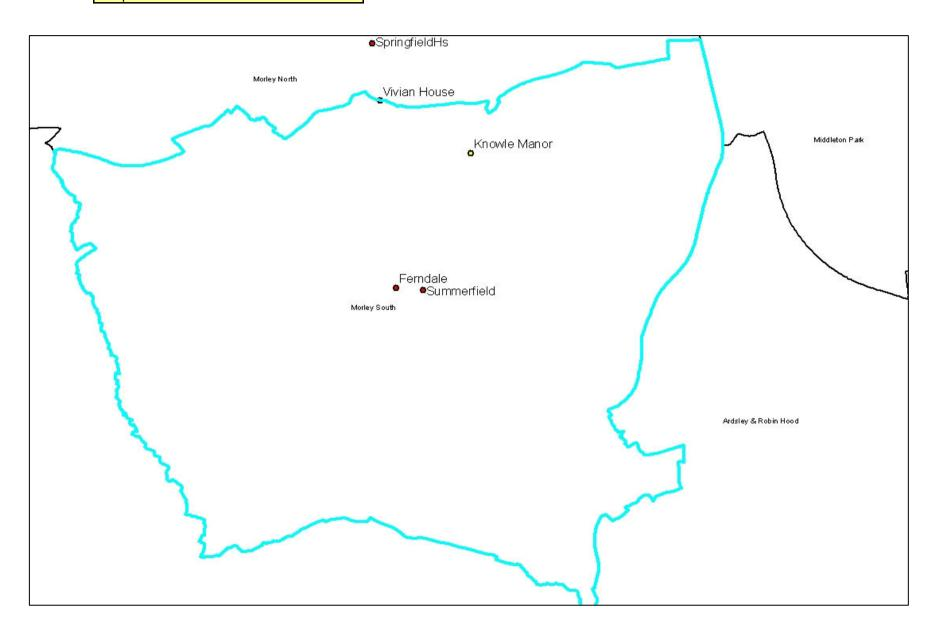
•	LA Home for Older People
	Independent Residential



This map shows Knowle Manor within the Morley South ward boundary. Independent Homes are also shown.

Key

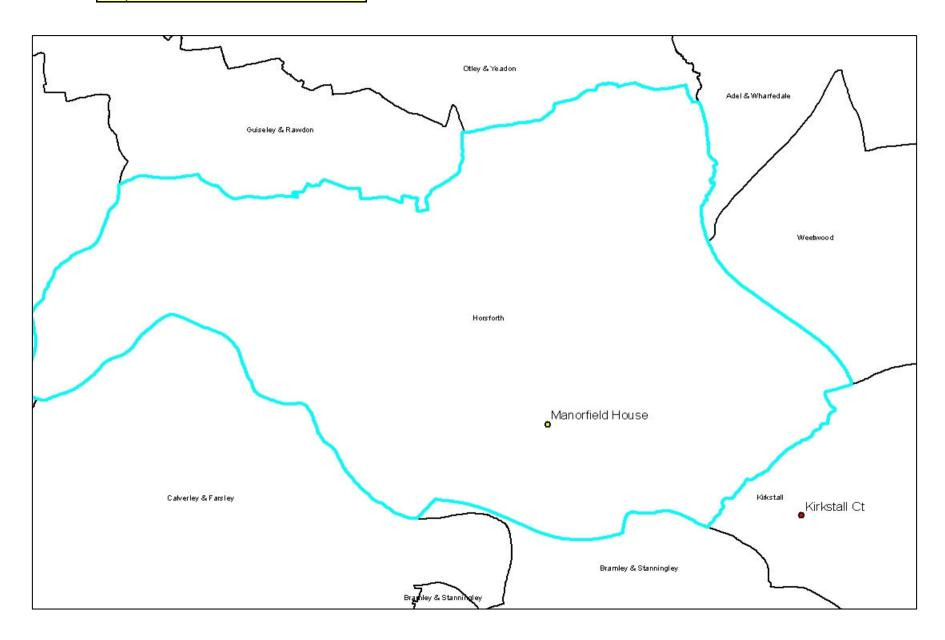
	LA Home for Older People
•	Independent Residential



This map shows Manorfield House within the Horsforth ward boundary. Independent Homes are also shown.

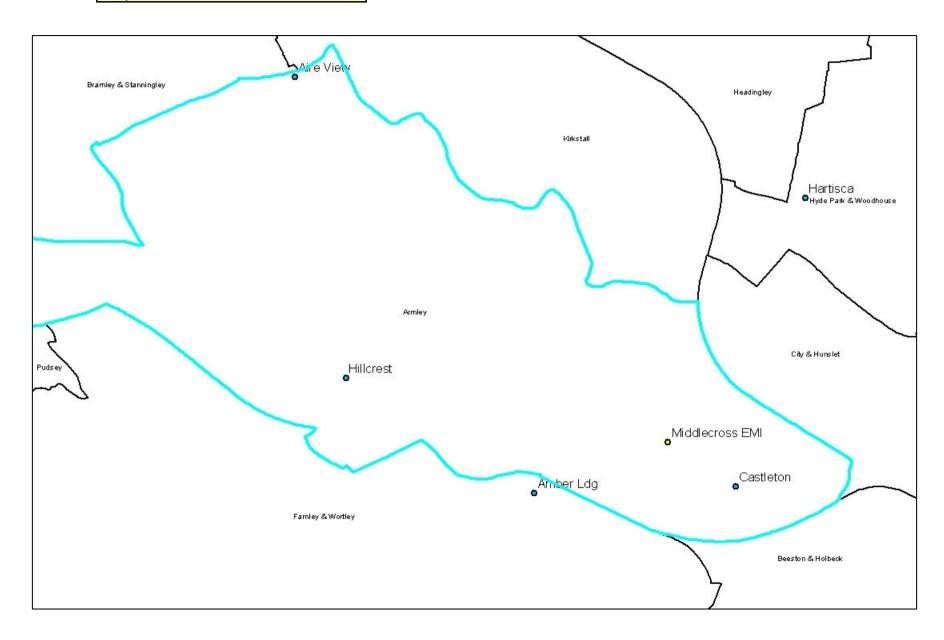
Key

LA Home for Older People
Independent Residential



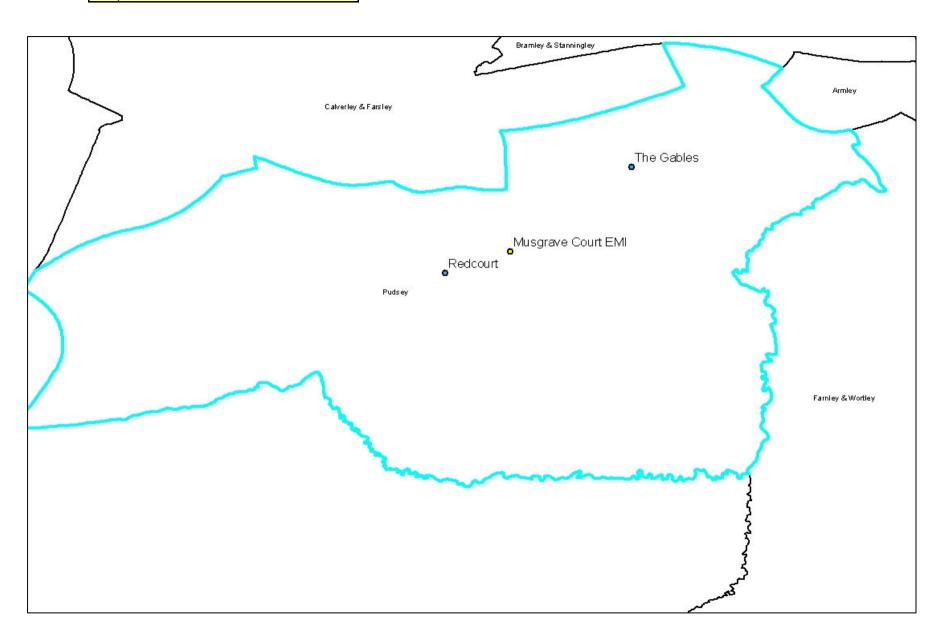
This map shows Middlecross EMI Home within the Armley ward boundary. Independent EMI Homes are also shown.

Key	•	LA Home for Older People
		Independent Residential EMI



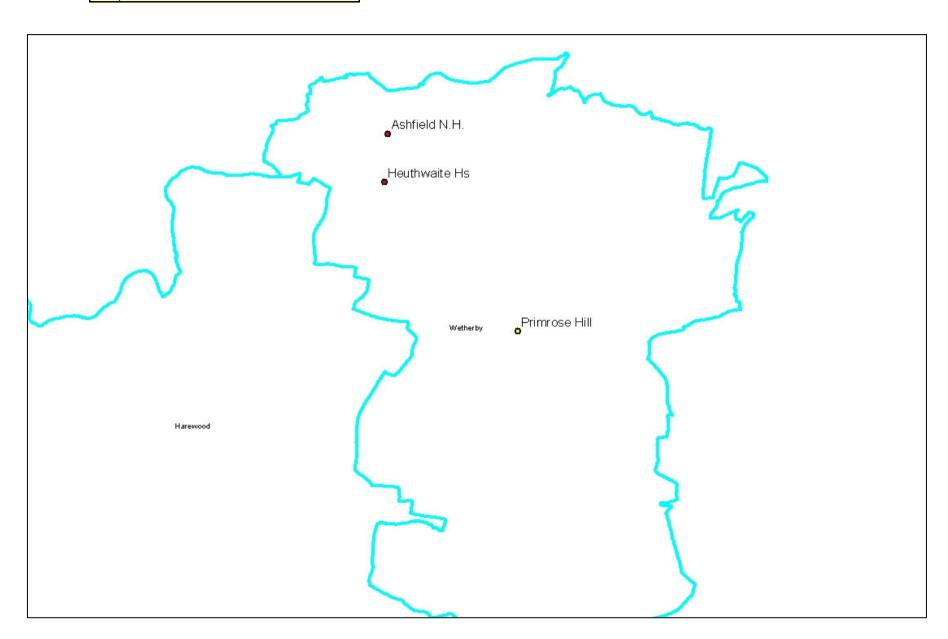
This map shows Musgrave Court EMI Home within the Pudsey ward boundary.
Independent EMI Homes are also shown.

Key	•	LA Home for Older People
	•	Independent Residential EMI



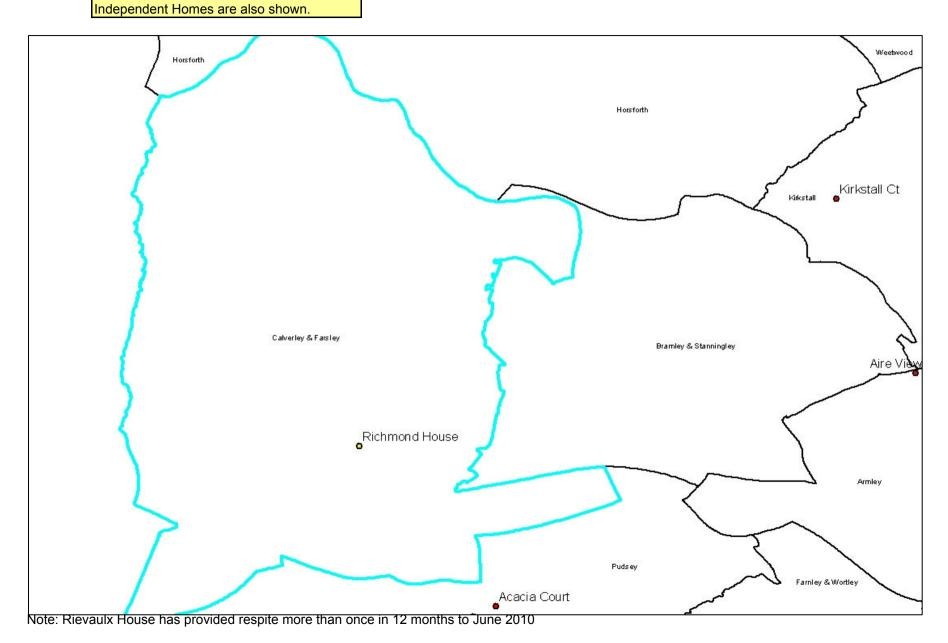
This map shows Primrose Hill within the Wetherby ward boundary. Independent Homes are also shown.

Key	•	LA Home for Older People
	•	Independent Residential



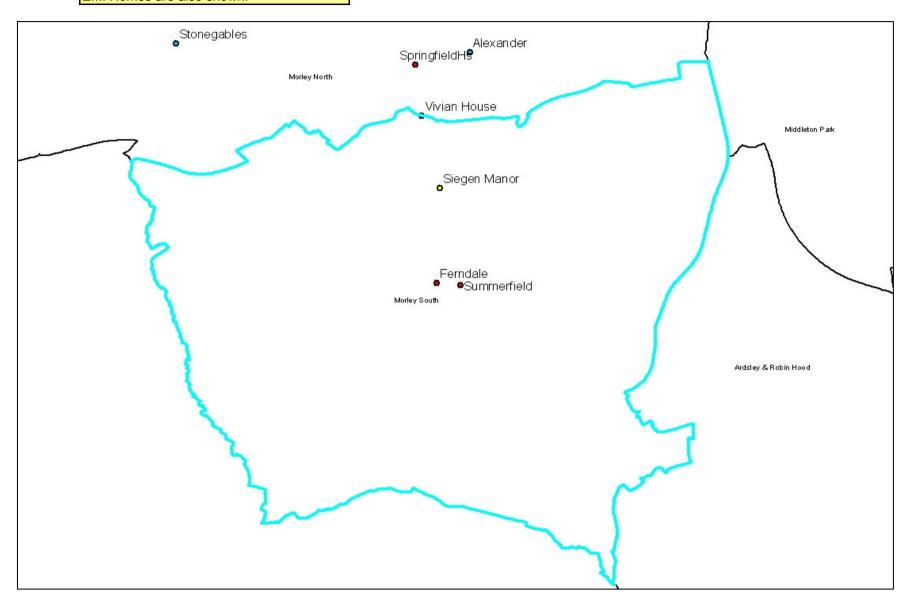
This map shows Richmond House within the Calverley & Farsley ward boundary.

Key	•	LA Home for Older People
	•	Independent Residential



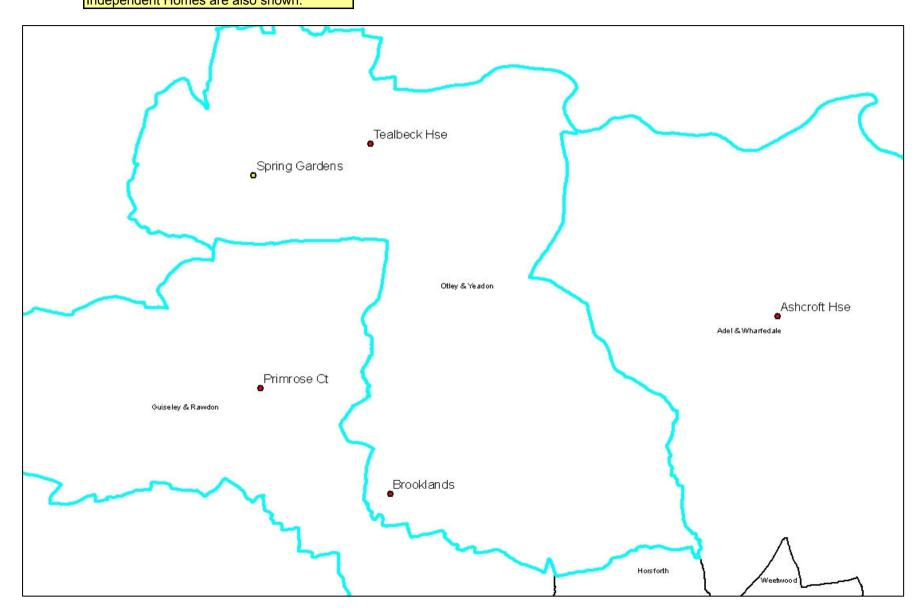
This map shows Siegen Manor within the Morley South ward boundary. Independent Residential and Independent EMI Homes are also shown.

Key	•	LA Home for Older People
	•	Independent Residential
	•	Independent Residential EMI



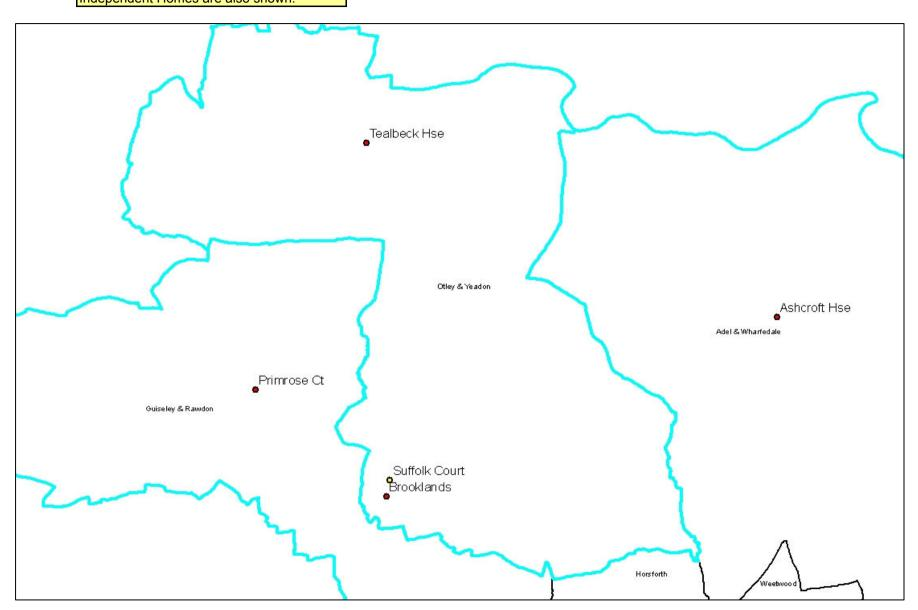
This map shows Spring Gardens within the Otley & Yeadon ward boundary.
Independent Homes are also shown.

Key	•	LA Home for Older People
	•	Independent Residential



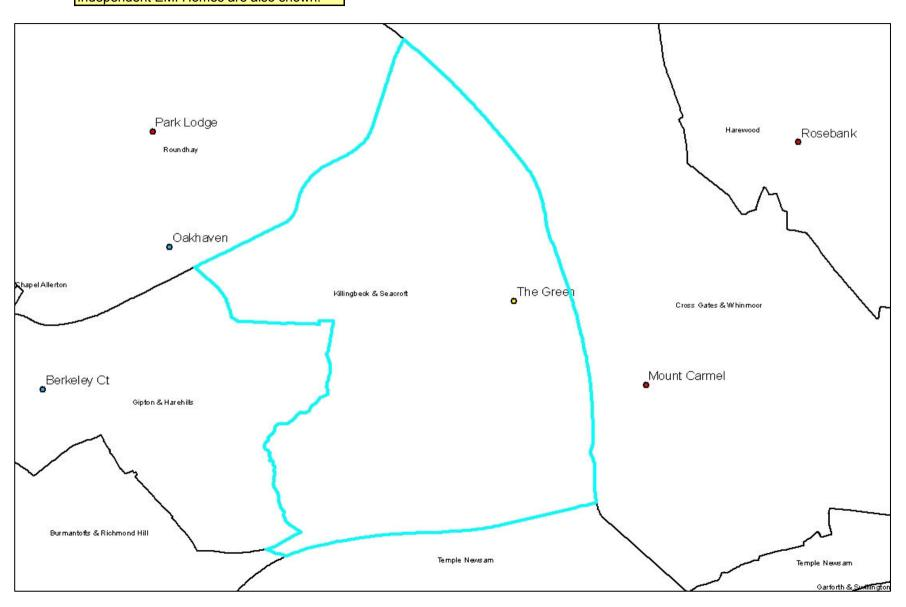
This map shows Suffolk Court within the Otley & Yeadon ward boundary.
Independent Homes are also shown.

Key	•	LA Home for Older People
	•	Independent Residential



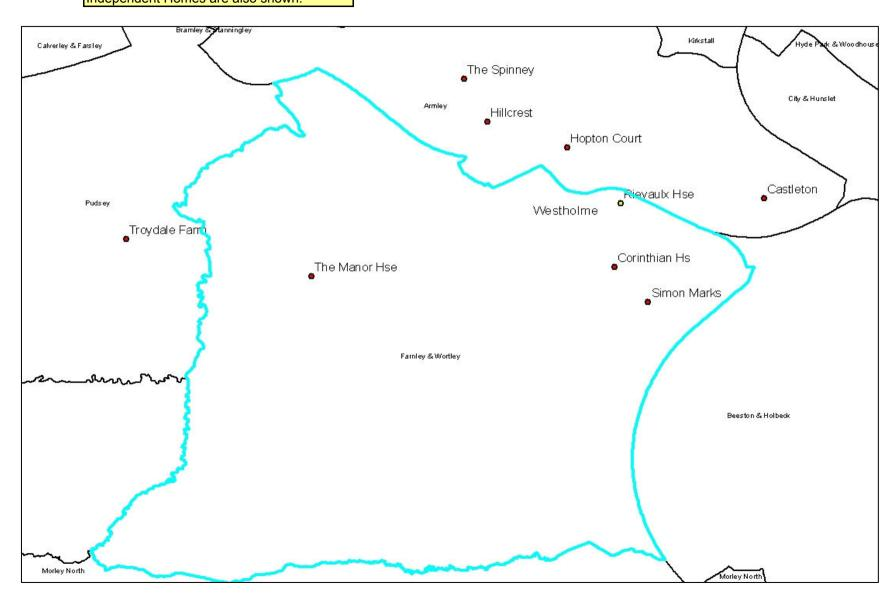
This map shows The Green within the Killingbeck & Seacroft ward boundary. Independent Residential and Independent EMI Homes are also shown.

Key	•	LA Home for Older People
	•	Independent Residential
	•	Independent Residential EMI



This map shows Westholme within the Farnley & Wortley ward boundary.
Independent Homes are also shown.

Key	•	LA Home for Older People
	•	Independent Residential



Note: Rievaulx House has provided respite more than once in 12 months to June 2010